Egyptian Journal of Aquatic Biology & Fisheries Zoology Department, Faculty of Science, Ain Shams University, Cairo, Egypt. ISSN 1110 – 6131 Vol. 26(5): 1139 – 1163 (2022) www.ejabf.journals.ekb.eg



## Anthropic Impacts on Aquatic Mangrove Ecosystems Worldwide

# Ana Grijalva-Endara<sup>1,3</sup>\*, Patricia Macias-Mora<sup>2</sup>, Miguel Antonio Puescas Chully<sup>3</sup>, Raúl Marcillo-Vallejo<sup>4</sup>, Lucrecia Cristina Moreno Alcivar<sup>3,5</sup>, Juan José Humanante Cabrera<sup>3</sup>, Joan Alberto Suárez Tomalá<sup>5</sup>

<sup>1</sup>Faculty of Chemical Sciences, University of Guayaquil, Guayaquil, Ecuador.

<sup>2</sup> Water Chemistry Laboratory INIAP, Guayaquil, Ecuador.

<sup>3</sup> Posgraduate School, National University of Tumbes, Tumbes, Peru.

<sup>4</sup> Navy Oceanographic and Antarctic Institute, Guayaquil, Ecuador.

<sup>5</sup> Faculty of Engineering Sciences, State University Santa Elena Peninsula, La Libertad, Ecuador.

## \*Corresponding author: <u>agrijalvae@untumbes.edu.pe</u>

# **ARTICLE INFO**

Article History: Received: Aug. 28, 2022 Accepted: Sept. 19, 2022 Online: Oct, 25, 2022

#### Keywords:

Bibliographic review, Anthropic activities, Climate change, Mangroves

# ABSTRACT

Mangrove aquatic ecosystems are among the most threatened environments in the world due to the effects of climate change and anthropogenic activities. This study aimed to identify the anthropic impacts on mangrove ecosystems worldwide to determine a bibliographic review of scientific articles referring to the subject of the study of the MDPI; Taylor & Francis and Google Scholar bases were developed. It was found that aquaculture and agricultural activities, sea level rise, pollution by the oil spills, plastic waste and heavy metal concentration, deforestation, population development, wastewater discharges, coral extraction for construction material, cumulative impacts of dams, overfishing and meteorological phenomena are the impacts that stalk and directly degrade mangrove ecosystems around the world. From the results recorded, it was concluded that the American continent and Asia are the most affected with respect to their mangrove forests.

# **INTRODUCTION**

Mangroves are tropical forests (Caldo *et al.*, 2008) considered one of the most productive ecosystems worldwide (Turner *et al.*, 2003; Bouillon *et al.*, 2008), which generally occupy shallow waters near the coastal profile and adjacent lands (Wolf, 2012; *Armono et al.*, 2022) and in turn act as nurseries for many species (Viet Dung *et al.*, 2021). Moreover, they maintain water quality and clarity (Alongi *et al.*, 2004), and protect the coasts from floods (Dahdouh-Guebas *et al.*, 2005; Chan-Keb *et al.*, 2021;; Waiyasusri & Chotpantarat, 2022; Zhang *et al.*, 2022), hurricanes and waves (Barbier, 2016). Mangrove soils are highly effective carbon sinks (Adame *et al.*, 2018), which store large amounts of carbon and prevent its entry into the atmosphere (Agraz-Hernández *et al.*, 2019).

ELSEVIER DOA

IUCAT



Globally, there are 152,000 km<sup>2</sup> of mangroves distributed in 123 countries (Palacios *et al.*, 2021); they are rich in carbon (Alongi, 2022; Pandisamy *et al.*, 2019). They cover approximately 13,776,000 hectares worldwide (Giri *et al.*, 2011; Sanderman, 2017), estimated between 60% and 70% of the coasts in the tropics and subtropics (Nathan *et al.*, 2020). These coasts are very dynamic due to the dense population of the canopy and the flooding of tides (Mohamad *et al.*, 2022). Mangroves are critical breeding habitats for fish, birds and marine mammals (Mumby *et al.*, 2004)/ the area where they are found is characterized by highly variable environmental factors, such as temperature, sedimentation and tidal currents (Nagelkerken *et al.*, 2008). Therefore, these tropical forests are purposed to mitigate the effects of climate change in coastal areas (Al-Guwaiz *et al.*, 2021; Zhu *et al.*, 2021).

Estimates of the cumulative loss of mangroves over the past 50 to 100 years range from 25% to 50% of the global area of this ecosystem (Mcleod *et al.*, 2011). Almost 100% of mangroves could be lost in the next 100 years (Duke *et al.*, 2007). The deforestation of mangroves is an issue of great concern worldwide; it is estimated that more than 35% has been lost (Hamilton & Casey, 2016; Huong Nguyen *et al.*, 2022). Despite the value they represent in the world, they are marginalized and degraded in numerous tropics (Araño Tagulao *et al.*, 2022).

Anthropogenic activities (Benson *et al.*, 2017) highly contribute to the degradation of mangrove ecological systems (Grellier *et al.*, 2017; Worthington & Spalding, 2018), in addition to the impact of agricultural activities (Friess, 2017; Velde *et al.*, 2019), human settlements, coastal defense, tourism, and aquaculture activities (Sousa & Small, 2021). These activities alter the natural dynamics of these ecosystems and inhibit their capacity to adapt to/ alleviate climate change (Silva *et al.*, 2020); therefore, human actions are one of the most relevant pressures faced by mangroves (Hinestroza-Mena *et al.*, 2021). It is estimated that the loss of mangrove forests worldwide represents 38% (Awty-Carroll *et al.*, 2021). In Latin America, despite the environmental management that has considerably developed in the last years (Silva *et al.*, 2014), it is still very common for problems associated with anthropic factors, such as pollution, destruction and the degradation of renewable natural resources and the environment (Chacón Abarca *et al.*, 2021).

Due to the effects of climate change (Escudero & Mendoza, 2021), the mangrove systems are among the most threatened ecosystems worldwide (Nguyen *et al.*, 2021). The elimination of mangroves leads to a collapse of intertidal food webs and coastal fisheries (Ellison *et al.*, 2005) and a rapid accumulation of acidic sulphides in the soil, increased coastal erosion, and sedimentation on coral reefs offshore (Canty *et al.*, 2018). In tropical and subtropical areas, mangroves are frequently used to stabilize the living coast (Fatoyinbo *et al.*, 2008; Fillyaw *et al.*, 2021), provide shelter, food, nesting space for more than 1300 species of animals and provide a variety of goods and services important to humanity (Li *et al.*, 2021).

The world's largest mangrove areas are located in low-latitude regions, such as Indonesia (22.6% of the world total), Australia (7.1%) and Brazil (7.0%) (Arai *et al.*, **2021**), the world's most developed mangrove forests can be found in the Sundarbans, the Mekong Delta, the Amazon, Madagascar, Southeast Asia (Giri *et al.*, **2011**). Indonesia has a great diversity of species of mangrove (48 especies) (Murdiyarso *et al.*, **2015**).

The scientific article was presented due to comprehend and determine the anthropogenic impacts of aquatic mangrove ecosystems on the five continents of planet earth; therefore, the study was based on identifying mangroves degraded by human activity and climate change all over the world.

# MATERIALS AND METHODS

This scientific article corresponds to the review of the bibliography which is the documentary operation of recovering a set of documents (Bernardo, 2010), or bibliographic references that are published in the world about a topic, an author, a publication or a specific work (Silamani & Guirao, 2015). The work of bibliographic review is part of a fundamental stage of any research project (Aleixandre *et al.*, 2011) and must guarantee the obtaining of the most important information in the field of study (Fernando-Navas *et al.*, 2014).

The bibliographic review of the research consists of reviewing the anthropic or anthropogenic impacts on aquatic mangrove ecosystems worldwid; to carry out the review, four stages are taken into account (Fig. 1).

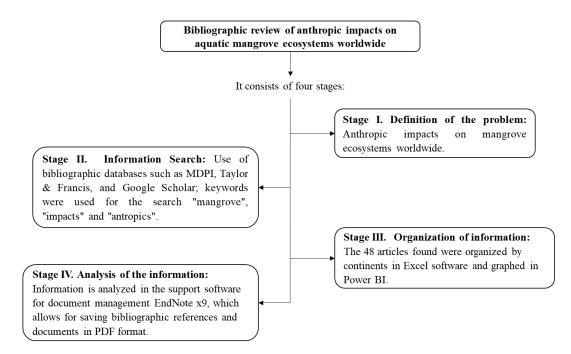


Fig. 1. Flowchart of the stages of the bibliographic review of the study

IUCAT



According to Fig. (1), the first stage of the research corresponds to the definition of the research problem; this must be clear enough to be able to carry out a bibliographic search that responds to the needs of the particular researcher, and that also allows the feedback of the researched (**Cué Brugueras** *et al.*, **2008**); therefore, the anthropic impacts on aquatic mangrove ecosystems worldwide are taken into account as a research problem.

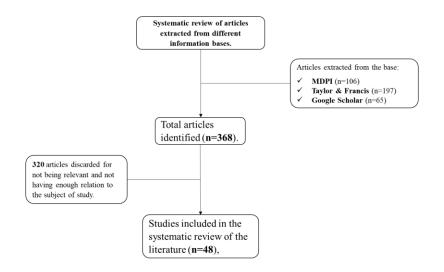
The second stage refers to the search for information, which for the bibliographic research process must have informative material such as books, journals of scientific dissemination, sites web and other information necessary to start the search (**Cisneros & Olave, 2012**); this is how the use of bibliographic bases of scientific articles such as MDPI is taken into account, besides Taylor & Francis and Google Scholar, using "mangrove", "impacts" and "antropics" as keywords for searching for information. At the stage of information organization (Stage III), it is relevant to systematically organize the documentation found that can be done both in a basic or detailed way (**Rivera & Garcia-Rojo, 2003**); therefore, the 48 articles found were organized in detail in the Excel software and graphed in POWER BI.

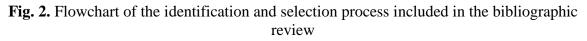
Finally, at the last stage (Stage IV), the analysis of the information is taken into account, which is the task that takes more time in the bibliographic research since it is expected to identify the contribution to be made. In fact, once the main documents are identified, it is necessary to carry out an analysis of co-citation of authors and co-occurrences to identify the research fronts and the authors with the most citations. For this purpose, the endNote X9 document management support software was used, which allows to save and order the bibliographic references by authors, in addition to saving the copy of the scientific article in PDF format (Fernández-Sora *et al.*, 2011).

A systematic review was carried out (Moher *et al.*, 2009; Palacios *et al.*, 2021), in which they conducted individual searches in the MDPI, Taylor & Francis and Google Scholar databases of published articles. In this literature review, the focus was on the anthropic impacts on mangrove aquatic ecosystems worldwide, taking into account only research published from 2017 to 2022 due to the constant research carried out on the subject under study; Likewise, only research in the English language was considered.

A total of 368 articles were obtained from the three databases: 106 from MDPI, 197 from Taylor & Francis and 65 from Google Scholar. All the extracted articles were discarded (320) for not having sufficient relevance with the subject of study; thus, there were 48 investigations for the development of the scientific article (Fig. 2).







## RESULTS

Reviewed the 48 scientific articles were found from the 31 studies of the MDPI base, 12 studies from the Taylor & Francis base and 5 studies from the Google Scholar base; these were duly ordered by continent as shown in Table (1).

**Table 1.** Results of the bibliographic review of the anthropic impacts of mangrove aquatic ecosystems worldwide

Continent	Country	Ubication	Anthropic impact	Article Base	Author
America	Brazil	Todos os Santos Bay mangroves, northwest coast	Weather Phenomena	Google Scholar	Vasconcelos et al. (2022)
	Brazil	Acaraú River Estuary, western coast of Ceará	Aquaculture activities, Plastic waste pollution and deforestation	Google Scholar	Jorge <i>et al.</i> (2021)
	Brazil	Peri-urban mangrove of the Itanhaém River, municipality of Itanhaém	Population development	Google Scholar	Domingues <i>et al.</i> (2021)
	Mexico	"Los Petenes" Biosphere Reserve, Campeche	Wastewater discharge and agricultural activities	MDPI	Chan <i>et al.</i> (2021)
	Puerto Rico	Piñones State Forest, coastal plain north of Loiza.	Wastewater discharge	MDPI	Gao and Yu (2021)
	Colombia	Alta Guajira mangrove, Guajira Peninsula	Overfishing and weather phenomena	MDPI	Vasquez and Sullivan







Continent	Country	Ubication	Anthropic impact	Article Base	Author
					(2021)
	Mexico	La Mancha lagoon, Gulf of Mexico	Deforestation	MDPI	Chacon <i>et al.</i> (2021)
	USA	Champagne Bay Mangroves, Port Fourchon, Louisiana	Weather phenomena and rising sea levels	MDPI	Cohen <i>et al.</i> (2021)
	Ecuador	Tropical forest of the Gulf of Guayaquil, province of Guayas and El Oro	Aquaculture activities	MDPI	Mereci <i>et al.</i> (2021)
	Panama	Parita Bay, central pacific coast	Aquaculture activities and agricultural activities	Taylor & Francis	Castillo <i>et al.</i> (2021)
	USA	Bookery Bay mangroves, Southwest Florida	Weather phenomena	MDPI	McCarthy et al. (2020)
	Colombia	The Majorcan swamps, the Pacific Ocean coast and the Caribbean Sea	Deforestation, population development and rising sea levels	MDPI	Villate <i>et al.</i> (2020)
	Brazil	Ceara river estuary	Weather phenomena and population development	MDPI	Dos Reis-Neto et al. (2019)
	Brazil	Guanabara Bay, Rio de Janeiro	Weather phenomena and population development	MDPI	Granado <i>et al</i> (2018)
	Honduras	Large mangrove, Guanaja Island	Weather phenomena	MDPI	Fickert (2018)
	Ecuador	Inner estuary of the Guayaquil Gulf, Trinitaria Island and Chupador Chico, Guayas	Overfishing	Google Scholar	Quevedo <i>et al.</i> (2018)
	Mexico	Punta Banda Estuary, Baja California Peninsula	Rising sea levels and population development	MDPI	Burke and Hinojosa (2018)
	Tanzania	Mangroves of the Rufiji delta	Weather phenomena and rising sea levels	Taylor & Francis	Nyangoko et al. (2021)
Africa	Mozambique	Cabo Delgado mangrove forests	Overfishing and coral extraction for building material	Taylor & Francis	Short <i>et al.</i> (2021)
	Nigeria	Warri mangroves	Oil spill contamination	Taylor & Francis	Adamu <i>et al.</i> (2018)
	Benin	Adounko and Djègbadji mangrove forests	Agricultural activities	Google Scholar	Akotossode et al. (2018)

Continent	Country	Ubication	Anthropic impact	Article Base	Author
Asia	Vietnam	Xuan Thuy mangrove, Red River Basin	Deforestation and aquaculture activities	MDPI	Huong <i>et al.</i> (2022)
	Vietnam	Mangroves of the Red River Delta and Tien Yen Bay	Plastic waste pollution	MDPI	Viet <i>et al.</i> (2021)
	Sri Lanka	Muthurajawela Marsh mangrove and Negombo Lagoon, western coastal plain	Population development	MDPI	Athukorala et al. (2021)
	China	Beilun Estuary, shores of Fangchenggang City	Plastic waste pollution	MDPI	Li et al. (2021
	Oman	Mangroves in the coastal area of the Gulf of Oman, Jask County	Rising sea levels	MDPI	Davar <i>et al.</i> (2021)
	Indonesia	Mangroves of eastern Surabaya, Java	Population development	MDPI	Summarmi et al. (2021)
	Vietnam	Mangroves in Thanh Hoa and Nghe An provinces	Aquaculture activities	MDPI	Nguyen <i>et al.</i> (2021)
	Malaysia	Johor National Parks, Peninsular Malaysia	Aquaculture activities and agricultural activities	MDPI	Kanniah <i>et al</i> (2021)
	Mauritius	South Coast Mangroves, Pointe d'Esny	Oil spill contamination	MDPI	Seveso <i>et al.</i> (2021)
	India	Sundarbans mangrove swamp, West Bengal coast	Rising sea levels	Taylor & Francis	Mohanty <i>et al.</i> (2021)
	Indonesia	East Java Mangroves, Java	Deforestation	MDPI	Rudianto et al. (2020)
	Southeast Asian	Mangrove forests of Malaysia, Singapore, northern Kalimantan, western Thailand, western Papua, and southern Sumatra	Agricultural activities and overfishing	MDPI	Sakti <i>et al.</i> (2020)
	Vietnam	Can Gio mangrove forests	Aquaculture activities and population development	MDPI	Le <i>et al.</i> (2020)
	United Arab Emirates	Khor al Beidha mangrove, Arabian Gulf, Umm Al Quwain	Heavy metal concentration contamination	MDPI	Samara <i>et al.</i> (2020)

EmiratesArabian Guil, Omm Al<br/>QuwainconcentrationMDP1(2020)PhilippinesDos Barangay Mangrove,<br/>Quezon ProvinceAquaculture activitiesMDP1Valenzuela et<br/>al. (2020)

IUCAT





Continent	Country	Ubication	Anthropic impact	Article Base	Author
	China	Riparian mangroves, Danshui	Heavy metal concentration contamination	MDPI	Yan <i>et al.</i> (2020)
	Vietnam	Mekong river delta mangroves	Aquaculture activities	Taylor & Francis	Bosma <i>et al.</i> (2019)
	Cambodia	Koh Kong Estuary	Cumulative impacts of dans	Taylor & Francis	Käkönen and Thuon (2019)
	Bangladesh	Sundarbans mangrove forests	Rising sea levels	Taylor & Francis	Ghosh <i>et al.</i> (2019)
Europe	France	Guadalupe Beaches, Guadalupe Island	Plastic waste pollution	MDPI	Lebordais et al. (2021)
	France	Mangrove forests of Mayotte, the Mozambique Channel and part of the Comoros archipelago	Population development	MDPI	Longépée <i>et al.</i> (2021)
	Ireland	Mangrove area throughout the country	Aquaculture activities	MDPI	Hastings <i>et al.</i> (2020)
	France	Mayotte mangrove, Mayotte archipelago	Wastewater discharge	Taylor & Francis	Trégarot <i>et al.</i> (2017)
Oceania	Fiji	Mangroves that flow into the sea, Viti Levu Island and Vanua Levu	Rising sea levels	MDPI	Zhu <i>et al.</i> (2021)
	Fiji	Ba Delta and Rewa Delta mangroves, northwest of Viti Levu	Aquaculture activities and agricultural activities	Taylor & Francis	Avtar <i>et al.</i> (2021)
	Australia	Gladstone Harbour, Queensland mangroves	Overfishing	Taylor & Francis	Flint <i>et al.</i> (2021)
	Australia	Mangrove forests of Comerong Island, south of Sydney	Rising sea levels	Taylor & Francis	Al-Nasrawi <i>et al.</i> (2018)

Table (1) shows that, in the American continent, 12 articles were identified from the MDPI base, 1 article from Taylor & Francis and 4 articles from Google Scholar; for the African continent, from the MDPI base no article was identified, from Taylor & Francis 3 articles and from Google Scholar 1 article; from the Asian continent, 15 articles were identified from the MDPI base; from Taylor & Francis 4 articles, and from Google Scholar no article was identified. For the European continent, from the MDPI base 3 articles were identified, from Taylor & Francis 1 article, and from Google Scholar no articles was identified. Whereas, for the continent of Australia, from the MDPI base 1 article was identified, from Taylor & Francis 3 articles, and from Google Scholar no articles were identified.

The bibliographic review of the investigated topic resulted in different anthropic impacts on mangroves on the planet, which is why the different anthropic impacts on each continent are identified through map graphs with their respective legends (Figs. 3-7).



Fig. 3. Anthropic impacts on mangrove aquatic ecosystems in the American continent



Fig. 4. Anthropic impacts on mangrove aquatic ecosystems in the African continent





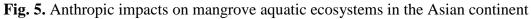
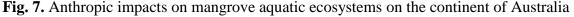




Fig. 6. Anthropic impacts on mangrove aquatic ecosystems in the European continent





## DISCUSSION

Based on data in Figs. (3- 7), the following anthropic impacts affecting aquatic mangrove ecosystems globally were identified:

## **Aquaculture activities**

Mangrove forests play an important role in mitigating climate change, but they are threatened by the expansion of aquaculture activities that represent a major impact on the decline of these forests (**Rodríguez Herrero & Bozada Robles, 2010**). In the American continent, it was identified in the mangrove areas of the estuary of the Acaraú River on the western coast of Ceará in Brazil (**Jorge Benevides** *et al.*, **2021**), the tropical mangrove forests of the Gulf of Guayaquil in the provinces of Guayas and El Oro in Ecuador (**Merecí-Guamán** *et al.*, **2021**), and the mangroves of Parita Bay on the central Pacific coast of Panama (**Castillo** *et al.*, **2021**).

Likewise, in the Asian continent aquaculture activities represent a threat to mangrove ecosystems; this problem was evidenced in the Mekong River Delta (**Bosma** *et al.*, 2020), in Can Gio (Le *et al.*, 2020), in the mangroves of Dos Barangay of the province of Quezon in the Philippines (Valenzuela *et al.*, 2020) and in the Xuan Thuy mangrove of the Red River in Vietnam (Huong Nguyen *et al.*, 2022). In addition, the mangroves of Thanh Hoa and Nghe province (Nguyen *et al.*, 2021), the mangrove forests of the National Parks of Johor, Peninsular Malaysia in Malaysia (Kanniah *et al.*, 2021) are also under threat. On the other hand, in Europe and Australia, this threat was evidenced in the mangrove area of the whole country of Ireland (Hastings *et al.*, 2020)



and in the mangroves of Ba Delta and Rewa Delta, the northwest of Viti Levu in Fiji (Avtar *et al.*, 2021).

#### **Agricultural activities**

Pollution caused by the bad practice of agricultural activities is worrying since they affect the degree of health and permanence of mangroves (**Olguín** *et al.*, **2007**). In the American continent, this problem was identified in the mangrove area of Parita Bay on the central Pacific coast of Panama (**Castillo** *et al.*, **2021**) and in the mangrove forests of the biosphere reserve "Los Petenes", Campeche in Mexico (**Chan-Keb** *et al.*, **2021**). While in the African continent, the problem is detected in the mangrove forests of Adounko and Djègbadji in Benin (**Akotossode** *et al.*, **2018**).

Simultaneously, this problem was evidenced in the mangrove area of Singapore, north of Kalimantan, west of Thailand, West Papua, south of Sumatra and Malaysia (Sakti *et al.*, 2020), in Australia in the Mangroves of Ba Delta and Rewa Delta, northwest of Viti Levu in Fiji (Avtar *et al.*, 2021) and in the Asian continent in the mangrove forests of the national parks of Johor, Peninsular Malaysia in Malaysia (Kanniah *et al.*, 2021).

#### **Rising sea levels**

It is common knowledge that sea level rise is a central part of the planet's response to human-induced global warming and is projected to continue to rise during the twentyfirst century and beyond, various investigations denote that this is a high risk factor for mangrove ecosystems in the world (**Yáñez-Arancibia** *et al.*, **1998**); thus, inthe American continent this affectation occurs in the mangroves of the bay of Champagne, Port Fourchon, Louisiana in the United States (**Cohen** *et al.*, **2021**), in the mangrove forests of the Ciénagas de Mallorquín, coast of the Pacific Ocean and Caribbean Sea of Colombia (**Villate Daza** *et al.*, **2020**), in the Punta Banda estuary of the Baja California Peninsula in Mexico (**Burke Watson** *et al.*, **2018**).

Similarly, in Africa, sea level rise occurs in the mangroves of the Rufiji Delta in Tanzania (Nyangoko *et al.*, 2022); likewise, this impact currently affects the Asian continent, in the mangroves of the coastal area of the Gulf of Oman, Jask County in Oman (Davar *et al.*, 2021), in the mangrove forests of Sundarbans in India and Bangladesh (Ghosh *et al.*, 2019; Mohanty *et al.*, 2021); and in Oceania this impact was evidenced in the mangroves that flow into the sea, Viti Levu Island and Vanua Levu in Fiji (Zhu *et al.*, 2021) and in the mangrove forests of Comerong Island, south of Sydney in Australia (Al-Nasrawi *et al.*, 2018).

## **Oil Spill Contamination**

This anthropogenic affectation was reported in the mangroves of the south coast, Pointe d'Esny in Mauritius, when the oil was released in coastal waters and washed towards the coast, and was deposited in the sediments that cover the fine highly sensitive feeding roots of mangrove trees in the area, preventing the respiration of the roots, stems, seedlings and surrounding sediments of these, as well as the fauna present in the burrows and hollows of the roots (Seveso *et al.*, 2021); likewise, this type of contamination was evidenced in Africa, in the mangroves of Warri in Nigeria (Adamu *et al.*, 2018).

#### **Plastic waste pollution**

Plastics are essential materials that play a fundamental role in the lives of people in the modern world, however, plastic pollution in the ocean has become a critical environmental problem, due to its durability and long service life directly affecting the life of mangrove aquatic ecosystems (**Jaén** *et al.*, **2019**). This problem was observed in the American continent in the estuary of the Acaraú River, western coast of Ceará in Brazil (**Jorge Benevides** *et al.*, **2021**).

Likewise, this impact was found in Asia, in the mangroves of the Red River Delta and Tien Yen Bay in Vietnam (**Viet Dung** *et al.*, **2021**) and in the Beilun estuary, coasts of the city of Fangchenggang in China (Li *et al.*, **2021**).

#### Heavy metal concentration contamination

Metalpollution in mangrove ecosystems is really complex because the bioavailability of pollutants is influenced by a combination of multiple environmental factors including discharge from rivers, temperature, salinity, organic matter concentrations, nutrients and other pollutants (Martínez-Alier, 2004). On the Asian continent, this affectation was observed in the Khor al Beidah mangrove, Arabian Gulf of um Al Quwain in the United Arab Emirates (Samara *et al.*, 2020); also, in the riparian mangroves of Danshui in China (Yam *et al.*, 2020).

#### Deforestation

Deforestation is considered one of the main anthropogenic causes of mangrove degradation, changes the phytogeographic landscape of mangroves and reduces their biological diversity (**Tovilla Hernández** *et al.*, **2001**). This impact not only decreases the number of mangrove specimens, but also produces ecological effects in the forest, such as stunted and shrubby growth, canopy opening, stem mortality, decreased regeneration of exploited species and changes in species composition, among others (**Walters**, **2005**). In America this anthropic impact is found in the estuary of the Acaraú River, western coast of Ceará in Brazil (**Jorge Benevides** *et al.*, **2021**), in the lagoon of La Mancha in the Gulf of Mexico (**Chacón Abarca** *et al.*, **2021**), in the Ciénagas de Mallorquín, coast of the Pacific Ocean and Caribbean Sea in Colombia (**Villate Daza** *et al.*, **2020**).

Similarly, this impact on mangrove ecosystems is found in the Xuan Thuy mangrove, Red River basin in Vietnam (**Huong Nguyen** *et al.*, 2022), and in the east Java mangroves in Indonesia (**Rudianto** *et al.*, 2020).



## **Population development**

The loss of mangrove ecosystems is closely related to the growth and density of the human population, so the larger the population of the areas near the forests, the greater the destruction and exploitation of these ecosystems (Mendoza Avilés *et al.*, 2019). In addition, population development constitutes a barrier to the inland expansion of mangrove ecosystems in the face of sea level rise (Uribe Pérez & Urrego Giraldo, 2009). This problem in the American continent was identified in the peri-urban mangrove of the Itanhaém River in the municipality of Itanhaém (Domingues Blotta *et al.*, 2021), in the estuary of the Ceará River (Dos Reis-Neto *et al.*, 2019), and in Guanabara Bay in Rio de Janeiro in Brazil (Granado *et al.*, 2018), in the Ciénagas de Mallorquín, pacific ocean coast and Caribbean Sea in Colombia (Villate Daza *et al.*, 2020), and finally, in the Punta Banda estuary, Baja California Peninsula in Mexico (Burke Watson & Hinojosa Corona, 2018).

Also, in the Asian continent, this problem was evidenced in the mangrove of Muthurajawela Marsh and Negombo Lagoon, western coastal plain of Sri Lanka (Athukorala *et al.*, 2021), in the mangroves of eastern Surabaya, Java in Indonesia (Sumarmi *et al.*, 2021) and in the mangrove forests of Can Gio in Vietnam (Le *et al.*, 2020). On the European continent, this impact was observed in the mangrove forests of Mayotte, Mozambique Channel and part of the Comoros archipelago belonging to France (Longépée *et al.*, 2021).

## Wastewater discharge

The discharge of wastewater or sewage is a serious problem because these are discharged into mangrove ecosystems directly, often without prior treatment, so they constitute not only an environmental aggression with a negative impact on these ecosystems, but also an imminent direct danger to human health (Zhindón *et al.*, 2018). This problem in the American continent, was evidenced in the biosphere reserve "Los Petenes" of Campeche in Mexico (Chan-Keb *et al.*, 2021) and in the state forest of Piñones, coastal plain north of Loíza in Puerto Rico (Gao & Yu, 2021); also in the European continent in the mangrove of Mayotte, archipelago of Mayotte belonging to France (Trégarot *et al.*, 2017).

#### **Coral extraction for building material**

Over-harvesting of a species in a breeding habitat, such as seagrass beds, can have side effects for later stages of adult life in different ecosystems, such as coral reefs (**Unsworth** *et al.*, **2008**). It was evidenced that on the African continent, in the mangrove forests of Cabo Delgado in Mozambique, excessive extraction of coral reefs occurs for the creation of building materials (**Short** *et al.*, **2020**).

## Weather phenomena

Meteorological phenomena are consequences of global climate change as a result of anthropogenic impact, this is how mangrove forests are often affected by storms, tropical cyclones, among others. On the continent of America, this affectation was identified in the mangroves of the bay of Todos os Santos (Vasconcelos Nascimento *et al.*, 2022), the estuary of the Ceará River (Dos Reis-Neto *et al.*, 2019) and the bay of Guanabara, Rio de Janeiro (Granado *et al.*, 2018) in Brazil, in the manglar of the Alta Guajira in Colombia (Vasquez-Carrillo & Sullivan Sealey, 2021), in the grande mangrove of the island of Guanaja in Honduras (Fickert, 2018), in the mangroves of Champagne Bay, Port Fourchon, Louisiana (Cohen *et al.*, 2021) and in the manglares of Bookery Bay, southwest Florida (McCarthy *et al.*, 2020) in USA. Likewise, this affectation was observed in the mangroves of the Rufiji delta in Tanzania (Nyangoko *et al.*, 2022).

# Cumulative impacts of dans

The Koh Kong estuary contains the mangrove forests of Southeast Asia and some of Cambodia's best-known villages, where crabs and fishing are vital to maintaining the livelihoods of most people; however, these mangrove ecosystems in Cambodia have been totally affected by the cumulative impacts of dams (**Käkönen & Thuon, 2019**).

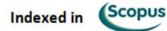
# Overfishing

Overfishing is one of the anthropic effects with the greatest impact on mangrove ecosystems due to overfishing that occurs when the mangrove's resource extraction capacity exceeds its renewal capacity (Martínez Ballesteros *et al.*, 2014). In America, this impact was identified in the mangrove swamp of Alta Guajira in Colombia (Vasquez-Carrillo & Sullivan Sealey, 2021) and in the interior estuary of the Gulf of Guayaquil of Trinitaria Island and Chupador Chico in Ecuador (Quevedo *et al.*, 2018). On the African continent this was evidenced in the mangrove forests of Cabo Delgado in Mozambique (Short *et al.*, 2020).

Similarly, overfishing was observed in the mangrove forests of Malaysia, Singapore, Northern Kalimantan, Western Thailand, West Papua and South Sumatra (**Sakti** *et al.*, **2020**). In Oceania this affectation was found in the mangroves of the port of Glandstone, Queensland in Australia (**Flint** *et al.*, **2021**).

# CONCLUSION

The bibliographic review resulted in 48 investigations being the most relevant to determine the object of study of the scientific article, identifying that much more information was found from the base of MDPI article base than from the Taylor & Francis and Google Scholar bases.





# ELSEVIER DOAJ



In the Asian and American continents, the greatest number of anthropic impacts on mangrove aquatic ecosystems were identified, among these are: aquaculture activities, sea level rise, population development, deforestation, meteorological phenomena and overfishing.

In the continents of Africa, Europe and Ausralia, fewer anthropic impacts were identified than in the continents of Asia and America, overfishing and sea level rise are the phenomena that most threaten the mangroves of these continents.

# REFERENCES

- Adame, F.; Brown, C.; Bejarano, M.; Herrera-Silveira, J.; Ezcurra, P.; Kauffman, J. and Birdsey, R. (2018). The undervalued contribution of mangrove protection in Mexico to carbon emission targets. Conservation Letters, 11: e12445. doi:http://dx.doi.org/10.1111/conl.12445
- Adamu, B.; Tansey, K. and Ogutu, B. (2018). Remote sensing for detection and monitoring of vegetation affected by oil spills. International Journal of Remote Sensing, 39(11): 3628-3645. doi:<u>https://doi.org/10.1080/01431161.2018.1448483</u>
- Agraz-Hernández, C. M.; Chan-Keb, C. A.; Muñiz-Salazar, R.; Peréz-Balan, R. A.; Osti-Sáenz, J.; Gutiérrez-Alcántara, E. J.; . . . Ruíz-Hernández, J. (2019). Relationship between blue carbon and methane and the hydrochemistry of mangroves in southeast Mexico. Applied Ecology and Environmental Research, 18(1): 1091-1106. doi:<u>http://dx.doi.org/10.15666/aeer/1801\_10911106</u>
- Akotossode, C. C.; Achoh, M. E.; Agadjihouede, H.; Vodougnon, H. M. B.; Amadou, A. S. and Tchabi, V. I. (2018). Etat des ressources naturelles de djegbadji et de adounko (site ramsar 1017) au sud-ouest benin (afrique de l'ouest) dans le contexte actuel de changement climatique. J. Rech. Sci. Univ. Lomé (Togo), 20(2): 19-33.
- Al-Guwaiz, S. M.; Alatar, A. A.; El-Sheikh, M. A.; Al-Gehni, G. A.; Faisal, M.; Qahtan, A. A., and Abdel-Salam, E. M. (2021). Role of Mangrove Rehabilitation and Protection Plans on Carbon Storage in Yanbu Industrial City, Saudi Arabia: A Case Study. Sustainability, 13(23): 13149. doi:doi:10.3390/su132313149
- Al-Nasrawi, A. K. M.; Hamylton, S. M.; Jones, B. G.; Hopley, C. A. and Al Yazichi, Y. M. (2018). Geoinformatics vulnerability predictions of coastal ecosystems to sea-level rise in southeastern Australia. Geomatics, Natural Hazards and Risk, 9(1): 645-661. doi:<u>https://doi.org/10.1080/19475705.2018.1470112</u>
- Aleixandre, R.; González, M.; Alonso, A. and González, J. (2011). Sources of bibliographic information (I). Fundamentals for carrying out bibliographic searches. Spanish Pediatric Act, 69(3): 131-136.
- Alongi, D. (2022). Impacts of Climate Change on Blue Carbon Stocks and Fluxes in Mangrove Forests. Forests, 13(2): 149. doi:<u>https://doi.org/10.3390/f13020149</u>
- Alongi, D. M.; Sasekumar, A.; Chong, V. C.; Pfitzner, J.; Trott, L. A.; Tirendi, F.; . .
   Brunskill, G. J. (2004). Sediment accumulation and organic material flux in a managed mangrove ecosystem: estimates of land ocean atmosphere exchange in peninsular Malaysia. Marine Geology, 208: 383-402.

- Arai, H.; Inubushi, K. and Chiu, C. Y. (2021). Dynamics of Methane in Mangrove Forest: Will It Worsen with Decreasing Mangrove Forests? Forests, 12(9): 1204. doi:https://doi.org/10.3390/f12091204
- Araño Tagulao, K. A.; B.I., B.; Allan, Hoi Kei, L. and Coutinho Calheiros, C. S. (2022). Mangrove Conservation in Macao SAR, China: The Role of Environmental Education among School Students. International Journal of Environmental Research and Public Health. 19(6): 3147. doi:https://doi.org/10.3390/ijerph19063147
- Armono, H. D.; Bromo, B. H.; Sholihin and Sujantoko. (2022). Numerical Study of Bamboo Breakwater for Wave Reduction. Fluids. 7(1): 14. doi:https://doi.org/10.3390/fluids7010014
- Athukorala, D.; Estoque, R. C.; Murayama, Y. and Matsushita, B. (2021). Ecosystem Services Monitoring in the Muthurajawela Marsh and Negombo Lagoon, Sri Lanka, for Sustainable Landscape Planning. Sustainability, 13(20): 11463. doi:https://doi.org/10.3390/su132011463
- Avtar, R.; Navia, M.; Sassen, J. and Fujii, M. (2021). Impacts of changes in mangrove ecosystems in the Ba and Rewa deltas, Fiji using multi-temporal Landsat data and Engineering Journal, social survey. Coastal 63(3): 386-407. doi:https://doi.org/10.1080/21664250.2021.1932332
- Awty-Carroll, K.; Bunting, P.; Hardy, A. and Bell, G. (2021). Evaluation of the Continuous Monitoring of Land Disturbance Algorithm for Large-Scale Classification. Remote sensing, 13(19): 3978. Mangrove doi:https://doi.org/10.3390/rs13193978
- Barbier, E. B. (2016). The protective service of mangrove ecosystems: A review of valuation methods. Marine Pollution Bulletin, 109(2): 676-681. doi:https://doi.org/10.1016/j.marpolbul.2016.01.033
- Benson, L.; Glass, L.; Jones, T. G.; Ravaoarinorotsihoarana, L. and Rakotomahazo, C. (2017). Mangrove Carbon Stocks and Ecosystem Cover Dynamics in Southwest Madagascar and the Implications for Local Management. Forests, 8(6): 190. doi:https://doi.org/10.3390/f8060190
- Bernardo, L. (2010). Inquiry project: the bibliographic review. Colombia. Retrieved from: http://www.javeriana.edu.co/prin/sites/default/files/La\_revision\_bibliografica.may 0
- Bosma, R. H.; Ha, T. T. P.; Hiep, T. Q.; Phuong, N. T. H.; Ligtenberg, A.; Rodela, R. and Bregt, A. K. (2020). Changing opinion, knowledge, skill and behaviour of Vietnamese shrimp farmers by using serious board games. The Journal of Agricultural Education and Extension, 26(2): 203-221. doi:https://doi.org/10.1080/1389224X.2019.1671205
- Bouillon, S.; Connolly, R. M. and Lee, S. Y. (2008). Organic matter exchange and cycling in mangrove ecosystems: Recent insights from stable isotope studies. Journal Research. of Sea 59(1): 44-58. doi:https://doi.org/10.1016/j.seares.2007.05.001
- Burke Watson, E. and Hinojosa Corona, A. (2018). Assessment of Blue Carbon Storage by Baja California (Mexico) Tidal Wetlands and Evidence for Wetland



Stability in the Face of Anthropogenic and Climatic Impacts. Sensors, 18(1): 32. doi:<u>https://doi.org/10.3390/s18010032</u>

- Caldo, S.; Conolly, R. and Lee, S. Y. (2008). Organic matter exchange and cycling in mangrove ecosystems: recent insights from stable isotope studies. Journal of Sea Research, 59(1): 44-58. doi:<u>https://doi.org/10.1016/j.seares.2007.05.001</u>
- Canty, S. W. J.; Preziosi, R. F. and Rowntree, J. K. (2018). Dichotomy of mangrove management: A review of research and policy in the Mesoamerican reef region. Ocean & Coastal Management, 157: 40-49. doi:https://doi.org/10.1016/j.ocecoaman.2018.02.011
- Castillo, Y. B.; Kim, K. and Kim, H. S. (2021). Thirty-two years of mangrove forest land cover change in Parita Bay, Panama. Forest Science and Technology, 17(2): 67-79. doi:<u>https://doi.org/10.1080/21580103.2021.1922512</u>
- Chacón Abarca, S.; Chávez, V.; Silva, R.; Martínez, M. L. and Anfuso, G. (2021). Understanding the Dynamics of a Coastal Lagoon: Drivers, Exchanges, State of the Environment, Consequences and Responses. Geosciences, 11(8): 301. doi:<u>https://doi.org/10.3390/geosciences11080301</u>
- Chan-Keb, C. A.; Agraz-Hernández, C. M.; Pérez-Balan, R. A.; Gutiérrez-Alcántara, E. J.; Muñiz-Salazar, R.; Reyes-Castellano, J. E. and Osti-Sáenz, J. (2021). Phytotoxicity in Seedlings of Rhizophora mangle (L.) Exposed to 2,4-Dichlorophenoxyacetic Acid under Experimental Conditions. Journal of Marine Science and Engineering, 9(12): 1417.
- **Cisneros, M. and Olave, G. (2012).** Writing and publication of scientific articles: Discursive approach. Colombia: Printed Editorial Image.
- Cohen, M. C. L.; de Souza, A. V.; Liu, K. B.; Rodrigues, E.; Yao, Q.; Pessenda, L. C. R.; . . . Dietz, M. (2021). Effects of Beach Nourishment Project on Coastal Geomorphology and Mangrove Dynamics in Southern Louisiana, USA. Remote sensing, 13(14): 2688. doi:<u>https://doi.org/10.3390/rs13142688</u>
- Cué Brugueras, M.; Díaz Alonso, G.; Díaz Martínez, A. G. and Valdés Abreu, M. d. l. C. (2008). The review article. Cuban Journal of Public Health, 34(4).
- Dahdouh-Guebas, F.; Jayatissa, L. P.; Di Nitto, D.; Bosire, J. O.; Lo Seen, D. and Koedam, N. (2005). How effective were mangroves as a defence against the recent tsunami? Current Biology, 15(12): R443-R447. doi:<u>https://doi.org/10.1016/j.cub.2005.06.008</u>
- Davar, L.; Griggs, G.; Danehkar, A.; Salmanmahiny, A.; Azarnivand, H. and Naimi, B. (2021). A Spatial Integrated SLR Adaptive Management Plan Framework (SISAMP) toward Sustainable Coasts. Water, 13(16): 2263. doi:https://doi.org/10.3390/w13162263
- Domingues Blotta, K.; Lopes Guimarães, L.; Quinoñes Braz, E. M.; Galvão Magenta, M. A.; Braga Ribeiro, R. and Giordano, F. (2021). Diagnosis of Periurban Mangroves after 20 years of anthropic impacts. Research, Society and Development, 10(1): e23610110657. doi:<u>https://doi.org/10.33448/rsdv10i1.10657</u>
- Dos Reis-Neto, A. S.; De Andrade Meireles, A. J. and Cunha-Lignon, M. (2019). Natural Regeneration of the Mangrove Vegetation on Abandoned Salt Ponds in Ceará, in the Semi-Arid Region of Northeastern Brazil. 11(2): 27. doi:<u>https://doi.org/10.3390/d11020027</u>

- Duke, N. C.; Meynecke, J. O.; Dittmann, S.; Ellison, A. M.; Anger, K.; Berger, U.; ... . Dahdouh-Guebas, F. (2007). A world without mangroves? Science, 317(5834): 41-42. doi:https://doi.org/10.1126/science.317.5834.41b
- Ellison, A. M.; Bank, M. S.; Clinton, B. D.; Colburn, E. A.; Elliott, K.; Ford, C. R.; . . . Webster, J. R. (2005). Loss of foundation species: consequences for the structure and dynamics of forested ecosystems. Frontiers in Ecology and the Environment. 3(9): 479-486. doi:https://doi.org/10.1890/1540-9295(2005)003[0479:LOFSCF]2.0.CO;2
- Escudero, M. and Mendoza, E. (2021). Community Perception and Adaptation to Climate Change in Coastal Areas of Mexico. Water, 13(18): 1-16. doi:https://doi.org/10.3390/w13182483
- Fatoyinbo, T. E.; Simard, M.; Washington-Allen, R. A. and Shugart, H. H. (2008). Landscap... scale extent, height, biomass, and carbon estimation of Mozambique's mangrove forests with Landsat ETM+ and Shuttle Radar Topography Mission elevation data. Journal of Geophysical Research, 113: G02S06. doi:https://doi.org/10.1029/2007JG000551
- Fernández-Sora, A.; Hernández-Díaz, D.; Rojas-Sola, J. I. and Serrano-Tierz, A. (2011). A historical review: from engineering drawing to design engineering. Dyna, 78(167): 17-26.
- Fernando-Navas, D.; Aponte-Mayor, G.; Betancourt-Buitrago, L. A. and Gómez-Luna, E. (2014). Methodology for bibliographic review and information management of scientific topics, through its structuring and systematization. Dyna, 81(184): 158-163.
- Fickert, T. (2018). Better Resilient than Resistant-Regeneration Dynamics of Storm-Disturbed Mangrove Forests on the Bay Island of Guanaja (Honduras) during the First Two Decades after Hurricane Mitch (October 1998). Diversity, 10(1): 8. doi:https://doi.org/10.3390/d10010008
- Fillyaw, R. M.; Donnelly, M. J.; Litwak, J. W.; Rifenberg, J. L. and Walters, L. J. (2021). Strategies for Successful Mangrove Living Shoreline Stabilizations in Shallow Water Subtropical Estuaries. Sustainability, 13(21): 11704. doi:https://doi.org/10.3390/su132111704
- Flint, N.; Anastasi, A.; De Valck, J.; Chua, E. M.; Rose, A. K. and Jackson, E. L. (2021). Using mud crabs (Scylla serrata) as environmental indicators in a harbour health report card. Australasian Journal of Environmental Management, 28(2): 188-212. doi:https://doi.org/10.1080/14486563.2021.1923579
- Friess, D. A. (2017). Mangrove rehabilitation along urban coastlines: A Singapore case Regional Studies Marine study. Science. 279-289. in 16: doi:https://doi.org/10.1016/j.rsma.2017.09.013
- Gao, Q. and Yu, M. (2021). Elevation and Distribution of Freshwater and Sewage Canals Regulate Canopy Structure and Differentiate Hurricane Damages to a Mangrove Forest. Basin Remote sensing, 13(17): 3387. doi:https://doi.org/10.3390/rs13173387
- Ghosh, M. K.; Kumar, L. and Kibet Langat, P. (2019). Geospatial modelling of the inundation levels in the Sundarbans mangrove forests due to the impact of sea level rise and identification of affected species and regions. Geomatics, Natural



Hazards and Risk, 10(1): 1028-1046. doi:https://doi.org/10.1080/19475705.2018.1564373

- Giri, C.; Ochieng, E.; Tieszen, L. L.; Zhu, Z.; Singh, A.; Loveland, T.; ... Duke, N. (2011). Status and distribution of mangrove forests of the world using earth observation satellite data. Global Ecology and Biogeography, 20(1): 154-159. doi:<u>https://doi.org/10.1111/j.1466-8238.2010.00584.x</u>
- Granado, R.; Pinto Neta, L. C.; Nunes-Freitas, A. F.; Voloch, C. M. and Lira, C. F. (2018). Assessing Genetic Diversity after Mangrove Restoration in Brazil: Why Is It So Important? Diversity, 10(2): 27. doi:<u>https://doi.org/10.3390/d10020027</u>
- Grellier, S.; Janeau, J. L.; Dang Hoai, N.; Nguyen Thi Kim, C.; Le Thi Phuong, Q.; Pham Thi Thu, T.; ... Marchand, C. (2017). Changes in soil characteristics and C dynamics after mangrove clearing (Vietnam). The Science of the total environment, 593: 654-663. doi:https://doi.org/10.1016/j.scitotenv.2017.03.204
- Hamilton, S. E. and Casey, D. (2016). Creation of a high spatio-temporal resolution global database of continuous mangrove forest cover for the 21st century (CGMFC-21). Global Ecology and Biogeography, 25(6): 729-738. doi:<u>https://doi.org/10.1111/geb.12449</u>
- Hastings, R.; Cummins, V. and Holloway, P. (2020). Assessing the Impact of Physical and Anthropogenic Environmental Factors in Determining the Habitat Suitability of Seagrass Ecosystems. Sustainability, 12(20): 8302. doi:<u>https://doi.org/10.3390/su12208302</u>
- Hinestroza-Mena, K. M.; Toro, V. G.; Londoño-Colorado, G. S.; Chávez, V.; García-Blanco, J. K. and Silva, R. (2021). Fine Spatial Scale, Frequent Morphological Monitoring of Urbanised Beaches to Improve Coastal Management. Journal of Marine Science and Engineering, 9(5): 550. doi:https://doi.org/10.3390/jmse9050550
- Huong Nguyen, T. M.; Quynh Le, T. P.; Van Hoang, V. and Tu Vu, C. (2022). Biodegradable and Seasonal Variation of Organic Carbon Affected by Anthropogenic Activity: A Case in Xuan Thuy Mangrove Forest, North Vietnam. Water, 14(5): 773. doi:<u>https://doi.org/10.3390/w14050773</u>
- Jaén, M.; Esteve, P. and Banos-González, I. (2019). Future teachers facing the problem of contamination of the seas by plastics and consumption. Eureka Magazine on Teaching and Dissemination of Sciences, 16(1): 1501. doi:<u>http://dx.doi.org/10.25267/Rev\_Eureka\_ensen\_divulg\_cienc.2019.v16.i1.1501</u>
- Jorge Benevides, J. d. A.; Camargo Maia, R. C. and Carvalho, I. (2021). Phenological monitoring for environmental impact assessment in estuarine mangroves in Northeastern Brazil. Ciência Florestal, 31(4): 1631-1653. doi:https://doi.org/10.5902/1980509839683
- Käkönen, M. and Thuon, T. (2019). Overlapping zones of exclusion: carbon markets, corporate hydropower enclaves and timber extraction in Cambodia. The Journal of Peasant Studies, 46(6): 1192-1218. doi:<u>https://doi.org/10.1080/03066150.2018.1474875</u>
- Kanniah, K. D.; Kang, C. S.; Sharma, S. and Amir, A. A. (2021). Remote Sensing to Study Mangrove Fragmentation and Its Impacts on Leaf Area Index and Gross Primary Productivity in the South of Peninsular Malaysia. Remote sensing, 13(8): 1427. doi:<u>https://doi.org/10.3390/rs13081427</u>

- Le, H. T.; Tran, T. V.; Gyeltshen, S.; Nguyen, C. P. T.; Tran, D. X.; Luu, T. H. and Duong, M. B. (2020). Characterizing Spatiotemporal Patterns of Mangrove Forests in Can Gio Biosphere Reserve Using Sentinel-2 Imagery. Applied sciences, 10(12): 4058. doi:https://doi.org/10.3390/app10124058
- Li, D.; Zhao, L.; Guo, Z.; Yang, X.; Deng, W.; Zhong, H. and Zhou, P. (2021). Marine Debris in the Beilun Estuary Mangrove Forest: Monitoring, Assessment and Implications. International Journal of Environmental Research and Public Health, 18(20): 10826.
- Longépée, E.; Ahmed Abdallah, A.; Jeanson, M. and Golléty, C. (2021). Local Ecological Knowledge on Mangroves in Mayotte Island (Indian Ocean) and Influencing Factors. Forest, 12(1): 53. doi:<u>https://doi.org/10.3390/f12010053</u>
- Martínez-Alier, J. (2004). Ecological-distributive conflicts and sustainability indicators. Ibero-American Journal of Ecological Economy, 1: 21-30.
- Martínez Ballesteros, Á. J.; Plaza Rodríguez, C. M. and Guevara, G. (2014). Contribution of litter from the black mangrove (avicennia germinans l.) in the Colombian Caribbean. Blue Moon Magazine (On Line), 38: 218-230.
- McCarthy, M. J.; Jessen, B.; Barry, M. J.; Figueroa, M.; McIntosh, J.; Murray, T.; .
   Muller-Karger, F. E. (2020). Automated High-Resolution Time Series Mapping of Mangrove Forests Damaged by Hurricane Irma in Southwest Florida. Remote sensing, 12(11): 1740. doi:<u>https://doi.org/10.3390/rs12111740</u>
- Mcleod, E.; Chmura, G. L.; Bouillon, S.; Salm, R.; Björk, M.; Duarte, C. M.; ... Silliman, B. R. (2011). A blueprint for blue carbon: toward an improved understanding of the role of vegetated coastal habitats in sequestering CO2. Frontiers in Ecology and the Environment, 9(10): 552-560. doi:https://doi.org/10.1890/110004
- Mendoza Avilés, H. E.; Aranda de la Torre, K. G. and Romero Aguirre, C. O. (2019). Analysis of the marketing channels that affect the capture of the red crab (Ucides Occidentalis) of the Association of crabbers July 6 of the Gulf of Guayaquil. University and Society Magazine, 11(1): 93-100.
- Merecí-Guamán, J.; Casanoves, F.; Delgado-Rodríguez, D.; Ochoa, P. and Cifuentes-Jara, M. (2021). Impact of Shrimp Ponds on Mangrove Blue Carbon Stocks in Ecuador. Forests, 12(7): 816. doi:<u>https://doi.org/10.3390/f12070816</u>
- Mohamad, N.; Ahmad, A.; Abdul Khanan, M. F. and Md Din, A. H. (2022). Surface Elevation Changes Estimation Underneath Mangrove Canopy Using SNERL Filtering Algorithm and DoD Technique on UAV-Derived DSM Data. International Journal of Geo-Information, 11(1): 32. doi:https://doi.org/10.3390/ijgi11010032
- Mohanty, P. C.; Shetty, S.; Mahendra, R. S.; Nayak, R. K.; Sharma, L. K. and Rama Rao, E. P. (2021). Spatio-temporal changes of mangrove cover and its impact on bio-carbon flux along the West Bengal coast, Northeast coast of India. European Journal of Remote Sensing, 54(1): 525-537. doi:https://doi.org/10.1080/22797254.2021.1977183
- Moher, D.; Liberati, A.; Tetzlaff, J. and Altman, D. G. (2009). Preferred reporting items for systematic reviews and meta-analyses: the PRISMA statement. PLoS Med, 6(7): e1000097. doi:<u>https://doi.org/10.1371/journal.pmed.1000097</u>





- Mumby, P. J.; Edwards, A. J.; Arias-González, J. E.; Lindeman, K. C.; Blackwell, P. G.; Gall, A.; . . . Llewellyn, G. (2004). Mangroves enhance the biomass of coral reef fish communities in the Caribbean. Nature, 427(6974): 533-536. doi:10.1038/nature02286
- Murdiyarso, D.; Purbopuspito, J.; Kauffman, J. B.; Warren, M. W.; Sasmito, S. D.; Donato, D. C.: . . . Kurnianto, S. (2015). The potential of Indonesian mangrove forests for global climate change mitigation. Nature Climate Change, 5: 1089-1092. doi:<u>http://dx.doi.org/10.1038/nclimate2734</u>
- Nagelkerken, I.; Blaber, S. J. M.; Bouillon, S.; Green, P.; Haywood, M.; Kirton, L. G.; . . . Somerfield, P. J. (2008). The habitat function of mangroves for terrestrial and marine fauna: A review. Aquatic Botany, 89(2): 155-185. doi:<u>https://doi.org/10.1016/j.aquabot.2007.12.007</u>
- Nathan, V. K.; Vijayan, J. and Ammini, P. (2020). Comparison of bacterial diversity from two mangrove ecosystems from India through metagenomic sequencing. Regional Studies in Marine Science, 35: 101184. doi:<u>https://doi.org/10.1016/j.rsma.2020.101184</u>
- Nguyen, H. T. T.; Hardy, G. E. S. J.; Le, T. V.; Nguyen, H. Q.; Le, D. H.; Nguyen, T. V. and Dell, B. (2021). Mangrove Dieback and Leaf Disease in Sonneratia apetala and Sonneratia caseolaris in Vietnam. Forests, 12(9): 1273. doi:<u>https://doi.org/10.3390/f12091273</u>
- Nyangoko, B. P.; Berg, H.; Mangora, M. M.; Shalli, M. S. and Gullström, M. (2022). Community perceptions of climate change and ecosystem-based adaptation in the mangrove ecosystem of the Rufiji Delta, Tanzania. Climate and Development, 1-13. doi:<u>https://doi.org/10.1080/17565529.2021.2022449</u>
- **Olguín, E. J.; Hernández, M. E. and Sánchez-Galván, G. (2007).** Pollution of mangroves by hydrocarbons and bioremediation, phytoremediation and restoration strategies. International Journal of Environmental Pollution, 23(3): 139-154.
- Palacios, O. A.; Adame-Gallegos, J. R.; Rivera-Chavira, B. E. and Nevarez-Moorillon, G. V. (2021). Antibiotics, Multidrug-Resistant Bacteria, and Antibiotic Resistance Genes: Indicators of Contamination in Mangroves? Antibiotics, 10(9): 1103. doi:<u>https://doi.org/10.3390/antibiotics10091103</u>
- Pandisamy, R.; Sivakumar, K.; Jayaraj, R.; Mohan, P. M. and Rana, T. (2019). Carbon Storage Potential of Mangroves – Are We Missing the Boat? Current science, 116: 889-891. doi:<u>https://doi.org/10.18520/cs/v116/i12/2071-2071</u>
- Quevedo, O.; Cerón, J.; Cerón, R.; Calderón, M. and Jaramillo, B. (2018). Referential seasonality of critical loads of sulfur on Rhizophora harrisonii in the port of Guayaquil. Wseas transactions on biology and biomedicine, 15: 23-34.
- **Rivera, F. and Garcia-Rojo, M. (2003).** Literature searches: new solutions to an old problem. Nephrology, 23(6): 487-496.
- **Rodríguez Herrero, H. and Bozada Robles, L. (2010).** Social vulnerability to climate change in the coasts of the Gulf of Mexico: an exploratory study. In Vulnerability of Mexican coastal areas to climate change (pp. 427-468): Autonomus University of Campeche.

- Rudianto, R.; Bengen, D. G. and Kurniawan, F. (2020). Causes and Effects of Mangrove Ecosystem Damage on Carbon Stocks and Absorption in East Java, Indonesia. Sustainability, 12(24): 10319. doi:https://doi.org/10.3390/su122410319
- Sakti, A. D.; Fauzi, A. I.; Wilwatikta, F. N.; Rajagukguk, Y. S.; Sudhana, S. A.; Yayusman, L. F.; . . . Wikantika, K. (2020). Multi-Source Remote Sensing Data Product Analysis: Investigating Anthropogenic and Naturogenic Impacts on Mangroves in Southeast Asia. Remote sensing, 12(17): 2720. doi:https://doi.org/10.3390/rs12172720
- Samara, F.; Solovieva, N.; Ghalayini, T.; Nasrallah, Z. A. and Saburova, M. (2020). Assessment of the Environmental Status of the Mangrove Ecosystem in the United Arab Emirates. Water, 12(6): 1623. doi:https://doi.org/10.3390/w12061623
- Sanderman, J. (2017). Global mangrove soil carbon: dataset and spatial maps. Retrieved from: <u>https://doi.org/10.7910/DVN/OCYUIT</u>
- Seveso, D.; Louis, Y. D.; Montano, S.; Galli, P. and Saliu, F. (2021). The Mauritius Oil Spill: What's Next? Pollutants, 1(1): 18-28. doi:<u>https://doi.org/10.3390/pollutants1010003</u>
- Short, R. E.; Mussa, J.; Hill, N. A. O.; Rowcliffe, M. and Milner-Gulland, E. J. (2020). Challenging assumptions: the gendered nature of mosquito net fishing and the implications for management. Gender, Technology and Development, 24(1): 66-88. doi:<u>https://doi.org/10.1080/09718524.2020.1729583</u>
- Silamani, J. and Guirao, A. (2015). Utility and types of literature review. Ene Journal of Nursing, 9(2).
- Silva, R.; Martínez, M. L.; Hesp, P. A.; Catalan, P.; Osorio, A. F.: Martell, R.; ... Govaere, G. (2014). Present and Future Challenges of Coastal Erosion in Latin America. Journal of Coastal Research, 71: 1-16. doi:<u>https://doi.org/10.2112/SI71-001.1</u>
- Silva, R.; Martínez, M. L.; Van Tussenbroek, B. I.; Guzmán-Rodríguez, L. O.; Mendoza, E. and López-Portillo, J. (2020). A Framework to Manage Coastal Squeeze. Sustainability, 12(24): 10610. doi:<u>https://doi.org/10.3390/su122410610</u>
- Sousa, D. and Small, C. (2021). Land Cover Dynamics on the Lower Ganges–Brahmaputra Delta: Agriculture–Aquaculture Transitions, 1972-2017. Remote sensing, 13(23): 4799. doi:<u>https://doi.org/10.3390/rs13234799</u>
- Sumarmi, S.; Purwanto, P. and Bachri, S. (2021). Spatial Analysis of Mangrove Forest Management to Reduce Air Temperature and CO2 Emissions. Sustainability, 13(14): 8090. doi:<u>https://doi.org/10.3390/su13148090</u>
- Tovilla Hernández, C.; De la Lanza Espino, G. and Orihuela Belmonte, D. E. (2001). Impact of logging on a mangrove swamp in South Mexico: cost / benefit analysis. Journal of Tropical Biology, 49(2): 571-580.
- Trégarot, E.; Failler, P. and Maréchal, J. P. (2017). Evaluation of coastal and marine ecosystem services of Mayotte: Indirect use values of coral reefs and associated ecosystems. International Journal of Biodiversity Science, Ecosystem Services & Management, 13(3): 19-34. doi:<u>https://doi.org/10.1080/21513732.2017.1407361</u>
- Turner, B. L.; Kasperson, R. E.; Matson, P. A.; McCarthy, J. J.; Corell, R. W.; Christensen, L.; . . . Schiller, A. (2003). A framework for vulnerability analysis

ELSEVIER DOAJ IUCAT



in sustainability science. Proceedings of the National Academy of Sciences of the United States of America, 100(14): 8074-8079. doi:https://doi.org/10.1073/pnas.1231335100

- Unsworth, R.; Salinas-de-Leon, P.; Garrard, S.; Jompa, J.; Smith, D. and Bell, J. (2008). High connectivity of Indo-Pacific seagrass fish assemblages with mangrove and coral reef habitats. Marine Ecology Progress Series, 353: 213-224. doi:https://doi.org/10.3354/meps07199
- Uribe Pérez, J. and Urrego Giraldo, L. E. (2009). Environmental management of mangrove ecosystems. Approach to the Colombian case. Management and Environment, 12(2): 57-72.
- Valenzuela, R.; Yeo-Chang, Y.; Park, M. S. and Chun, J.-N. (2020). Local People's Participation in Mangrove Restoration Projects and Impacts on Social Capital and Livelihood: A Case Study in the Philippines. Forests, 11(5): 580. doi:<u>https://doi.org/10.3390/f11050580</u>
- Vasconcelos Nascimento, D.; Mara Hadlich, G.; Ferreia Mendonça, L. F.; Domingos Lentini, C. A.; Barreto Mascarenhas, R. and Balbino da Silva, J. J. (2022). Spatial evolution of supramareal hypersaline plans associated with mangrove forests: anthropic and natural factors on the Todos os Santos bay, northeast coast of Brazil. Raega - O Espaço Geográfico em Análise, 53: 116-138. doi:http://dx.doi.org/10.5380/raega.v53i0.79573
- Vasquez-Carrillo, C. and Sullivan Sealey, K. (2021). Biodiversity of Upwelling Coastal Systems of the Southern Caribbean Sea Adjacent to Guajira Peninsula. Journal of Marine Science and Engineering, 9(8): 846. doi:<u>https://doi.org/10.3390/jmse9080846</u>
- Velde, K.; Hugé, J.; Friess, D. A.; Koedam, N. and Dahdouh-Guebas, F. (2019). Stakeholder discourses on urban mangrove conservation and management. Ocean Coastal Management, 178: 104810. doi:https://doi.org/10.1016/J.OCECOAMAN.2019.05.012
- Viet Dung, L.; Huu Duc, T.; Thi Khanh Linh, L.; Thi Dieu Ly, T.; Anh Duong, H. and Thi My Hao, N. (2021). Depth Profiles of Microplastics in Sediment Cores from Two Mangrove Forests in Northern Vietnam. Journal of Marine Science and Engineering, 9(12): 1381. doi:<u>https://doi.org/10.3390/jmse9121381</u>
- Villate Daza, D. A.; Sánchez Moreno, H.; Portz, L.; Portantiolo Manzolli, R.; Bolívar-Anillo, H. J. and Anfuso, G. (2020). Mangrove Forests Evolution and Threats in the Caribbean Sea of Colombia. Water, 12(4): 1113. doi:<u>https://doi.org/10.3390/w12041113</u>
- Waiyasusri, K. and Chotpantarat, S. (2022). Spatial Evolution of Coastal Tourist City Using the Dyna-CLUE Model in Koh Chang of Thailand during 1990-2050. International Journal of Geo-Information, 11(1): 49. doi:https://doi.org/10.3390/ijgi11010049
- Walters, B. B. (2005). Ecological effects of small-scale cutting of Philippine mangrove forests. Forest Ecology Management, 206: 331-348. doi:https://doi.org/10.1016/J.FORECO.2004.11.015
- Wolf, B. (2012). Ecosystem of the Mangroves. NRES 323 International Resource Management.

- Worthington, T. A. and Spalding, M. (2018). Mangrove Restoration Potential: A global map highlighting a critical opportunity. Retrieved from
- Yam, R. S. W.; Fan, Y. T.; Tan, Z.; Wang, T. D. and Chiu, C. Y. (2020). Assessing Impacts of Metallic Contamination along the Tidal Gradient of a Riverine Mangrove: Multi-metal Bioaccumulation and Biomagnification of Filter-Feeding Bivalves. Forests, 11(5): 504. doi:<u>https://doi.org/10.3390/f11050504</u>
- Yáñez-Arancibia, A.; Twilley, R. R. and Lara-Domínguez, A. L. (1998). Mangrove ecosystems in the face of global climate change. Wood and Forests, 4(2): 3-19.
- Zhang, Y.; Gui, H.; Zhang, S. and Li, C. (2022). Diversity and Potential Function of Prokaryotic and Eukaryotic Communities from Different Mangrove Sediments. Sustainability, 14(6): 3333. doi:<u>https://doi.org/10.3390/su14063333</u>
- Zhindón, R.; Cartuche, D.; España, P. and Maldonado, M. (2018). Environmental evaluation of residual waters: estuary and mangrove el macho of the city of Machala. Paper presented at the Conference Proceedings UTMACH.
- Zhu, B.; Bai, Y.; He, X.; Chen, X.; Li, T. and Gong, F. (2021). Long-Term Changes in the Land–Ocean Ecological Environment in Small Island Countries in the South Pacific: A Fiji Vision. Remote sensing, 13(18): 3740. doi:https://doi.org/10. 3390/rs13183740





# ELSEVIER DOAJ

